## A470 BLAENAU FFESTINIOG TO CANCOED IMPROVEMENTS (G1874)

## ARCHAEOLOGICAL RECORDING REPORT

## REPORT 621

Part 2

Plates

Prepared for White Young Green plc and Gwynedd Consultancy Environment Directorate December 2005

Ymddiriedolaeth Archaeolegol Gwynedd Gwynedd Archaeological Trust



Plate 1 Site 17 Sub-rectangular scoop



Plate 2 Site 17 Sub-rectangular scoop, excavation trench



Plate 3 Site 25 Small circular feature



Plate 4 Site 25 Small circular feature, excvation trench



Plate 5 Site 33a Embanked curvilinear enclosure in 1992



Plate 6 Site 33a Embanked curvilinear enclosure in 2005



Plate 7 Site 33a Embanked curvilinear enclosure, excavation trench



Plate 8 Site 33b Possible cairn



Plate 9 Site 33b Possible cairn, excavation showing bedrock



Plate 10 Site 39 a and b Settlement and road



Plate 11 Site 39 a Settlement, excavation trench



Plate 12 Site 39b Road, excavation trench



Plate 13 Site 3(13) Crane



Plate 14 Site 3(13) Crane



Plate 15 Bridge 67, general view



Plate 16 Bridge 67, girder panel E side



Plate 17 Bridge 67, parapet turret and railings E side, W facing



Plate 18 Bridge 67, parapet turret W side, E facing



Plate 19 Bridge 67, girder end fitted to baulk



Plate 20 Bridge 68, general view



Plate 21 Bridge 68, general view



Plate 22 Bridge 68, girder panel E side



Plate 23 Bridge 68, underside



Plate 24 Bridge 68, by Bleasdale 1879



Plate 25 Bridge 68, parapet turret E side , E facing



Plate 26 Bridge 68, parapet turret E side , W facing




Plate 27 Road embankment, W side



Plate 28 Road embankment, E side




Plate 29 Masonry styles; mixed stone below, slate above



Plate 30 Masonry styles; slate with spray concrete render and pointing



Plate 31 Masonry styles; roadside parapet, dry laid slate



Plate 32 Masonry styles; earlier drystone masonry exposed by erosion




Plate 33 Incline tunnel, W side



Plate 34 Incline tunnel, W side, partial blocking within tunnel



Plate 35 Incline tunnel, E side



Plate 36 Afon Barlwyd tunnel, E side



Plate 37 Afon Barlwyd tunnel, two phases of masonry within roof



Plate 38 Afon Barlwyd tunnel, W side



Plate 39 Llechwedd / sidings link tunnel, E side



Plate 40 Llechwedd / sidings link tunnel, W side



Plate 41 Site 3(3) Railway bridge



Plate 42 Site 3(4) Railway bridge



Plate 43 Site 3(11) Weighbridge house



Plate 44 Site 10 Field barn Tal-y-Waenydd



Plate 45 Site 10 Field barn Tal-y-Waenydd



Plate 46 Site 27 Peat cutting



Plate 47 Site 27 Peat cutting, associated shelter



Plate 48 Site 4 Footpath



Plate 49 Site 5 Road revetment Crimea Road



Plate 50 Site 5 Road revetment Crimea Road



Plate 51 Site 5b Area with stone footings



Plate 52 Site 6 Afon Barlwyd culvert, south end



Plate 53 Site 6 Afon Barlwyd culvert, central covered part



Plate 54 Site 6 Afon Barlwyd culvert, north end



Plate 55 Site 7 Slate tip Llechwedd quarry



Plate 56 Site 9 Graffiti stones



Plate 57 Site 9 Graffiti stones



Plate 58 Site 11 Retaining wall, entrance to Oakeley complex



Plate 59 Site 12 Tip south of Bryntirion



Plate 60 Site 13 Dry-stone field boundary, Bryntirion



Plate 61 Site 14 Roadside quarry scoops



Plate 62 Site 14 Roadside quarry scoops



Plate 63 Site 15 Track to Fridd-y-bwlch reservoir



Plate 64 Site 18 Small quarry



Plate 65 Site 19 Slate dump



Plate 66 Site 20 Esgidiau Meirw



Plate 67 Site 20 Esgidiau Meirw, detail



Plate 68 Site 20 Esgidiau Meirw, stone



Plate 69 Site 21 Remains of dry-stone wall



Plate 70 Site 22 Rectangular enclosure




Plate 71 Site 23 Field boundary



Plate 72 Site 24 Small roadside quarries



Plate 73 Site 28 Trackway to Chwarel Gethin



Plate 74 Site 29 Small slate dump



Plate 75 Site 31 Remains of the Crimea Inn



Plate 76 Site 32 Slate turnpike milestone



Plate 77 Site 37 Dry-stone field boundary



Plate 78 Site 40 Small quarry



Plate 79 Site 40 Sheepfold




Plate 80 Site 41 Field wall/bank



Plate 81 Site 43 Slate tips, Oakeley Complex (shelters)



Plate 82 Site 43 Slate tips, Oakeley Complex (track)



Plate 83 Site 62 St Mihangel's stone and well



Plate 84 Site 38 Pre-turnpike road



Plate 85 Site 35 Pre-turnpike road



Plate 86 Site 61 Pre-turnpike road quarry pit



Plate 87 Site 61 Pre-turnpike road quarry



Plate 88 Site 35 Pre-turnpike road, boulder edging



Plate 89 Site 37 Pre-turnpike road



Plate 90 Site 30 Pre-turnpike road



Plate 91 Site 26 Pre-turnpike road



Plate 92 Site 26a Pre-turnpike road



Plate 93 Site 26c Pre-turnpike road



Plate 94 Site 16 Pre-turnpike road